

## **GLOBE - Franklin Climate Change Poster**

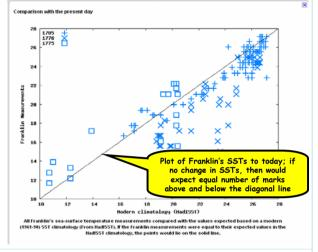
Exploring Climate Connections between the Past and Today
Sea Surface Temperature



Observations of the warmth of the sea-water, &c. by Fahrenheit's thermometer; with the other remarks made on board the Reprifal, Capt. Wycks, bound from Philadelphia to France, in October and November 1776.

	,			101020	//				
Date.	Hour A. M.	P. M. Temp. of Air.	Temp, of Water.	Wind.	Courfe.	Diftance.	Latit. N.	Long. W.	Remarks.
Octo. 31	ro	4 76	70 71 78	SSE	ЕЬЯ	135	38 12	70 30	Left the capes Thursday night, Oftober 29, 1776.
Nov. 1	10	4 7I	8x	wsw	EIN	109	No ob.	68 12	
=	12 8	4 67	75 78 76	l		141	ditto.	65 23	Some fpacks in the water these
3	12	4 70	76 76 76	NA	ESE LE E b S	160	37 0	62 7	two last nights.
-	9	1 68	76 76 76 76 78 76		NbE	194	36 26	58 8	Ditto.
5	8	8 68		$\prec$	Franklin'				Ditto.
_	12	4 70	75 75		s SSTs	63	35 21	55 3	,
-6	8 12 8		75 76 77 78	Ebn	S 50 E	75	35 33	53 52	,
- 7 8	12	4	70 77 77		N 30 W	108	36 6	50 46	
_	9	25	77	SPE	N 49 E	175	38 a	50 I	
9	9	75	77 77 70	s w	N 33 E	175	39 39	46 55	

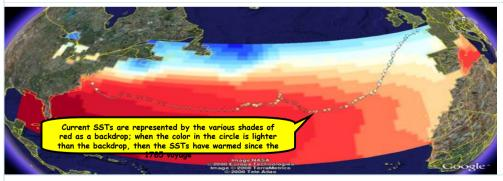


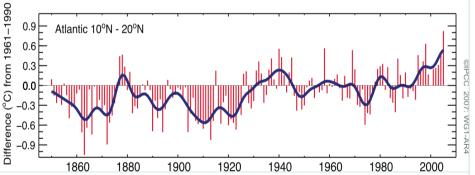


Franklin's Sea Surface Temperature Readings (1776)

The Gulf Stream as Diagrammed by Franklin

**Three Franklin Voyages Compared to Current** 





**Visualized Comparison of Sea Surface Temperatures (1785 to Current)** 

Sea Surface Temperatures have Increased; However More Data is Needed

**GLOBE – Student Climate Research Campaign** 

Franklin Climate Change Video Sponsors: ACRE, APS, Friends of Franklin, GLOBE (special thanks to NASA/NOAA)

Further Information: GLOBE.gov/scrc, OldWeather.org, Met-ACRE.org, Ben1776.com, CitizenScienceAlliance.org, barrygoldsteinmusic.com

Technical Advisors: ACRE US CEDS, Google-UK

GLOBE Help Desk: Help@GLOBE.gov

Franklin Images above used Courtesy of American Philosophical Society Library