Fort Worth District Water Management: Forecast Informed Reservoir Operations (FIRO)

Date: 13 September 2019

Audience: Workshop on Forecast Informed Reservoir Operations (UTA) Jerry L. Cotter P.E., Chief Water Resources

U.S. Army Corps of Engineers, Fort Worth District

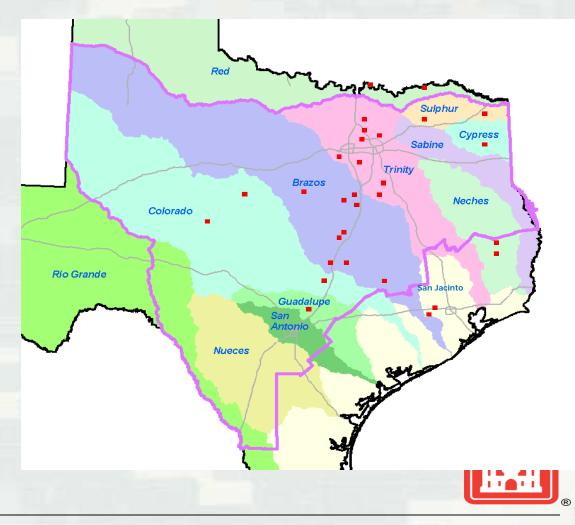
Lavon Lake

BEEEEE

Statewide Reservoir Development Background

Multi-purpose

- ► FDR, WS, hydro, env, rec, navigation
- Critical to the early development of Texas
- Significant federal economic contribution
- Planned/constructed dams 111/32
 - ► 1st Marshall Ford Dam (Lake Travis) 1942
 - ► Last Cooper (Jim Chapman Reservoir) 1991
- 9 M ac-ft conservation storage
 - ► 20% 25% surface water storage
 - ► State and local authority
- 16 M ac-ft flood storage in 31 federal dams
 - ► USACE authority
- Costs (2013)
 - ► Construction \$8.2 billion
 - ► Benefits \$76\$100+ billion (flood only)
 - ► B/C ratio 9+:1
- Annual recreation visits 22 M



Water Management Operational Objectives

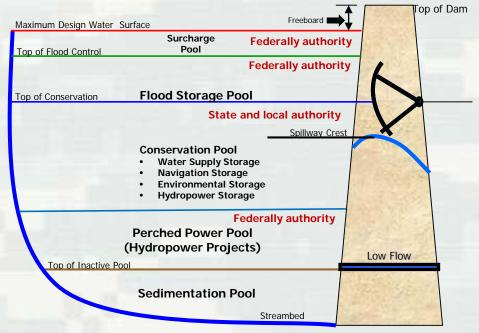
USACE Operational goals

- ► Follow published plans of operation target maximum DS flows
- ► Operate as a system
- Retain flood inducing runoff until safe to release into DS areas
- ► Fill conservation pools
- ► Make water supply releases from conservation pools
- Empty flood pools quickly
- Minimize usage of surcharge pools
- ► Utilize forecasts for forecast informed reservoir operations

USACE Tools

- ► USGS managed Cooperative Streamgage Program observation network
- ► NWS precipitation, weather and climate forecasts
- ► Forecasting tools, analysis and data
- Coordinate and communicate with partners and stakeholders
 - ► Collaborate with NWS for operations and public flood warnings!

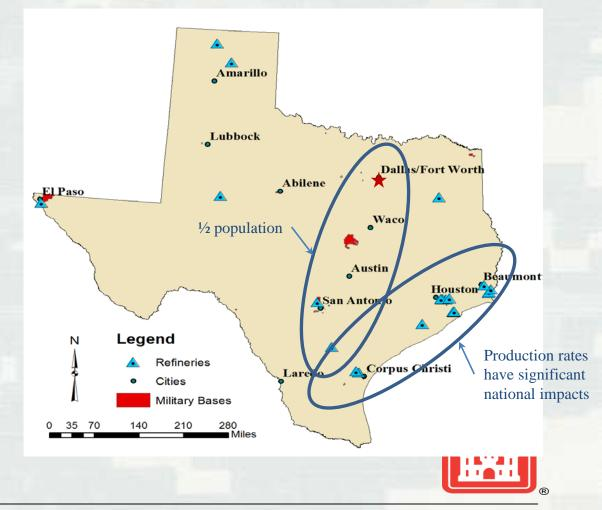
Pool Allocations





Why Consider FIRO?


- Population growth (water supply and flood risk)
- Significant water needs along the coast for petroleum and related manufacturing
- Extreme climate variability and possible climate change
 - ► Extreme flooding
 - ► Extreme drought
- Responsibility to maximize the benefits of the reservoirs for citizens of Texas



Current FIRO Opportunities

Current FIRO

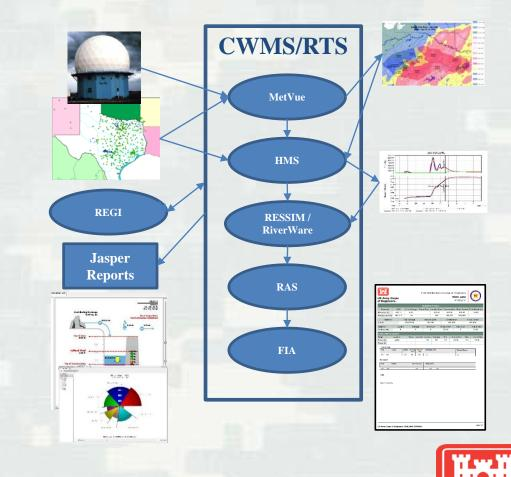
- Tainter gate projects, release less earlier for longer periods with reliable forecasts
- Seasonal pools
- Monitor and react to drought conditions and drought forecasts
 - Retain 5% or 1' of flood storage (seasonal and stipulations)
 - Drought contingency plans and related drought activities





USACE Tools and Technologies

- Real-time forecasting with CWMS/RTS
- Planning with WAT
- System of tools
- Data use and management



RiverWare as a Watershed Management Tools

- \$50 million investment
- \$27 million USBR, TVA, USACE
- Capable of modeling all water in and out of each system, monthly, daily and hourly
- Wide array of simulation capabilities
- Multi-objective analysis
- Probabilistic results
- Internal methods and data accessible

Meet all DSS System Management Needs – Planning, Operating, Analysis, Negotiations

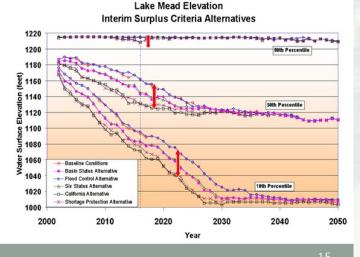
Risk Analysis for Ensembles

- Stochastic Input
- Stochastic Output
- Evaluate using GPAT (Graphical Policy Analysis Tool)
- Distribute runs to multiple cores on a machine

SINGLMALE

Graphical Policy Analysis Tool (GPAT)

Excel-based Tool for statistical analysis of ensemble output



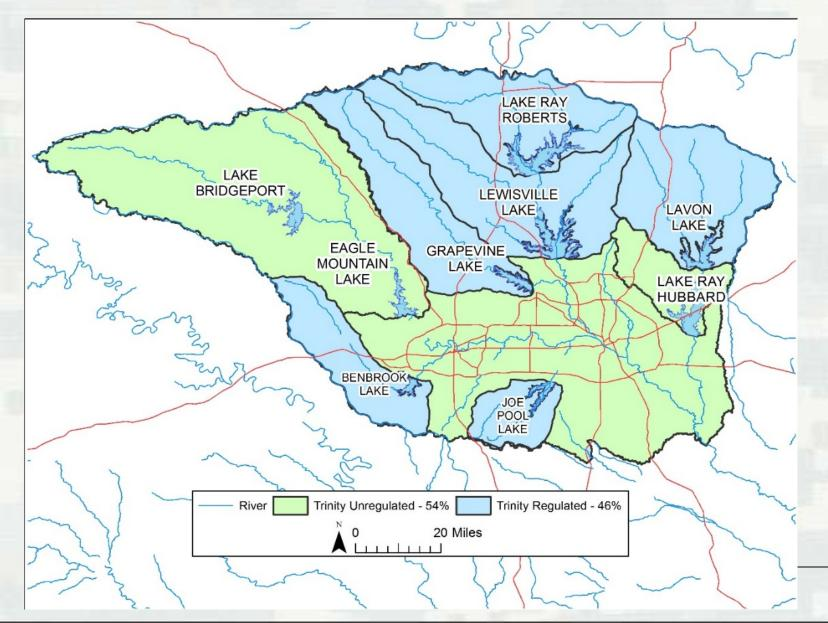
BUILDING STRONG_®

Challenges

- Decisions can have significant consequences
- Water rights and ownership of pools (consistency and risk/funding)
- Cumulative impacts of drought and flooding over time
- Uncertainty associated with precipitation, weather and climate forecasts
- Inter and intra basin transfers (water pipelines)
- Non-stationarity in Brazos and Colorado Basins
- Involves probabilities and risk
- Lack of understanding of climate change
- Lack of research in our region (tools, analysis and data)
- Impacts of water operations National Environmental Policy Act (NEPA)



Dallas-Fort Worth - Flood Risk and Water Supply System



 6 multi-purpose reservoirs (1952-1987)

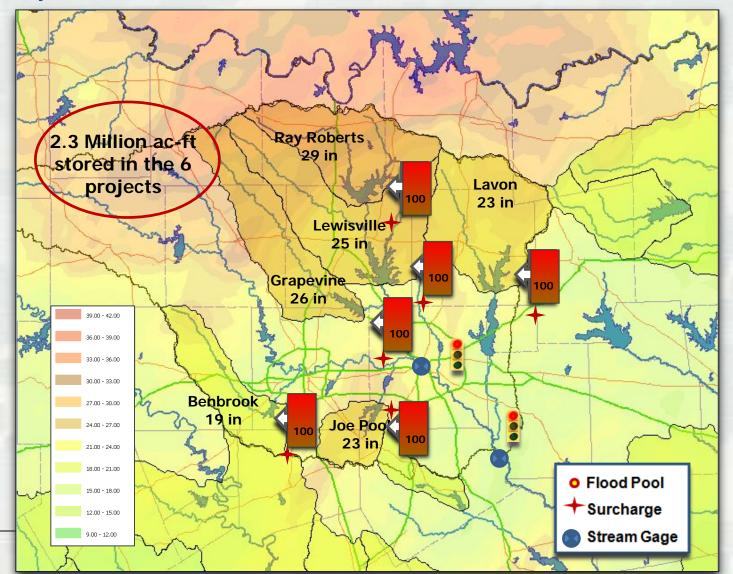
- 2 federal levee systems
- \$100+ billion in
 - damages prevented
- Water supply for 7.4 million



Dallas-Fort Worth Flood Control System Operations

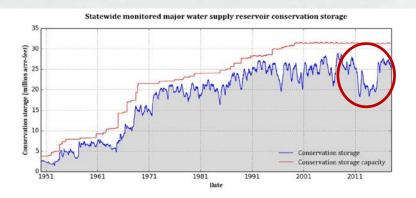
May-June 2015

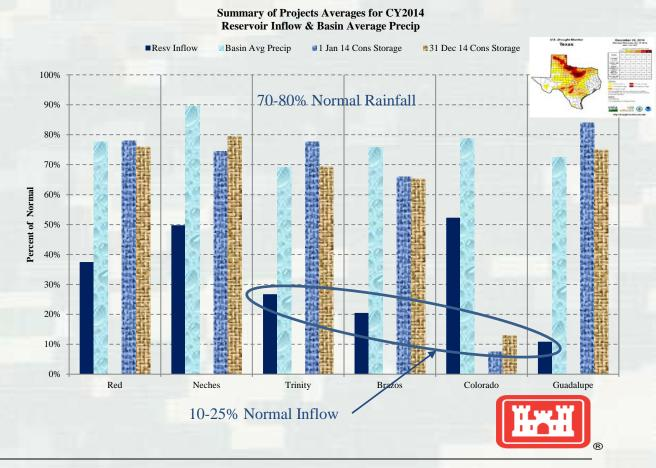
- Rainfall totals approaching 39"
- Basin average rainfall of 20" – 30" (entire upper Trinity River)
- Completely filled all flood storage within reservoirs
- System taxed to limit
- Surcharge operations all 6 reservoirs
- Unprecedented event



Impacts of Drought on Water Availability

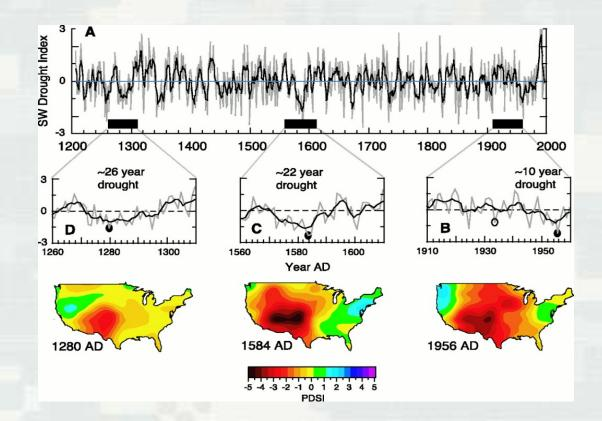
- Inflow changes rapidly with small changes in precipitation
- Sequential drought years are greatest threat





Climate Variability - Historical Perspective

- Significant Historical Droughts
 - ► 1271-1297 (26 years)
 - ► 1570-1592 (22 years)
 - ► 1947-1957 (10 years)
- WS yields determined based on the 1947-1957 drought period
- Greater risk on WS



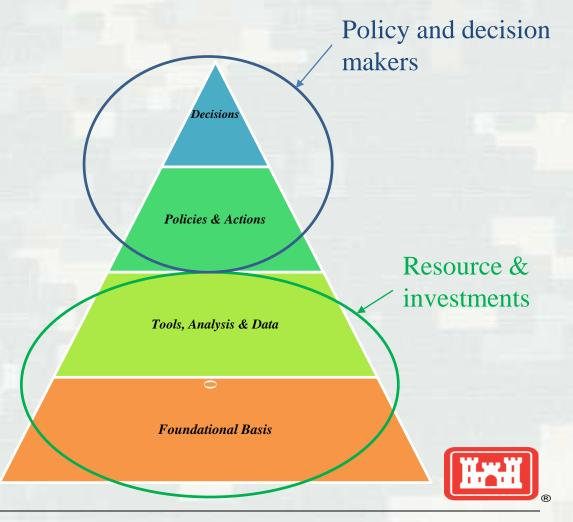
What major civilization shift occurred as a result of the 1271-1297 drought?

The Anasazi civilization fled their homeland south and east toward the Rio Grande and Colorado River to find better water sources.



Roadmap to Increasing the Use of FIRO

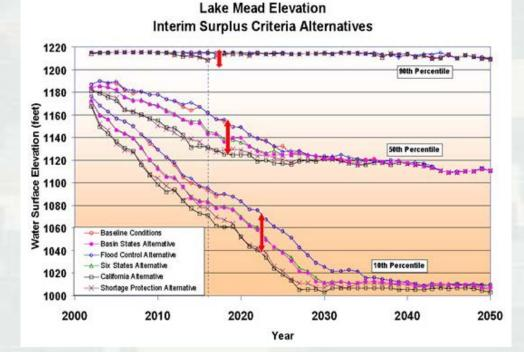
- Funding & resources
- Research that produces methods, analysis and data that can be implemented operationally
- Implement the research in operational tools
- Pilot reservoirs/watersheds
- Testing and evaluation of tools and data
- Policy decisions related to use of the new tools, analysis and data



Future FIRO Opportunities

Future FIRO opportunities

- ► Water Supply
 - Utilize historical observations of inflow and storage
 - Utilize probabilistic forecasts of runoff and climate/weather forecasts (WS stakeholder decision)
- ► Flood Risk
 - Utilize historical flood observations
 - Utilize probabilistic forecasts and seasonality of flooding with climate/weather forecast (USACE with local input)
 - Must consider dam safety and dam safety status





Suggested Research

- Climate and climate trend study for Texas
 - Significant climate variability in central Texas
 - ▶ ¹⁄₂ Population at risk along I35 corridor
 - ► Refinery and other coastal industry
 - Agricultural industry
- Improved climate and weather predictions (regionally)
 - Near real-time water models for entire watersheds
 - Probabilistic forecast data
 - Verification studies
 - Policy and Actions





Acknowledgements and Questions?

- You!
- UTA
- Federal partners
 - Federal Emergency Management Agency (FEMA)
 - United States Geological Survey (USGS)
 - ► National Weather Service (NWS)



