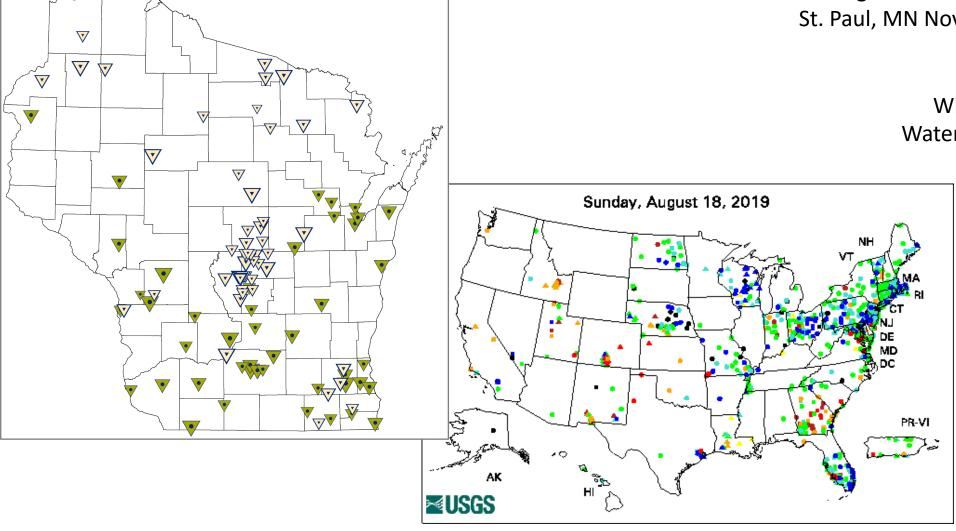
Past Precipitation as Tool to Anticipate Hydrological Drought and Groundwater Flooding

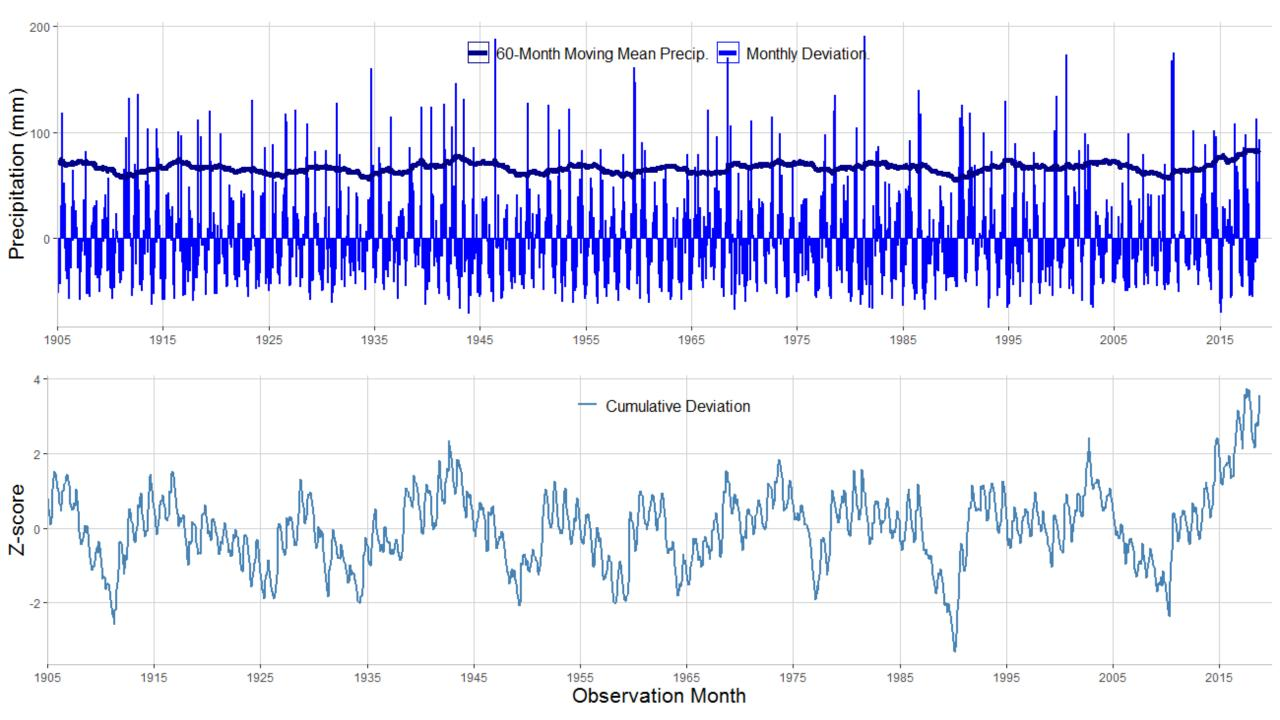
Midwest DEWS Regional Partner Meeting St. Paul, MN November 2018

> Bob Smail Wisconsin DNR Water Use Section

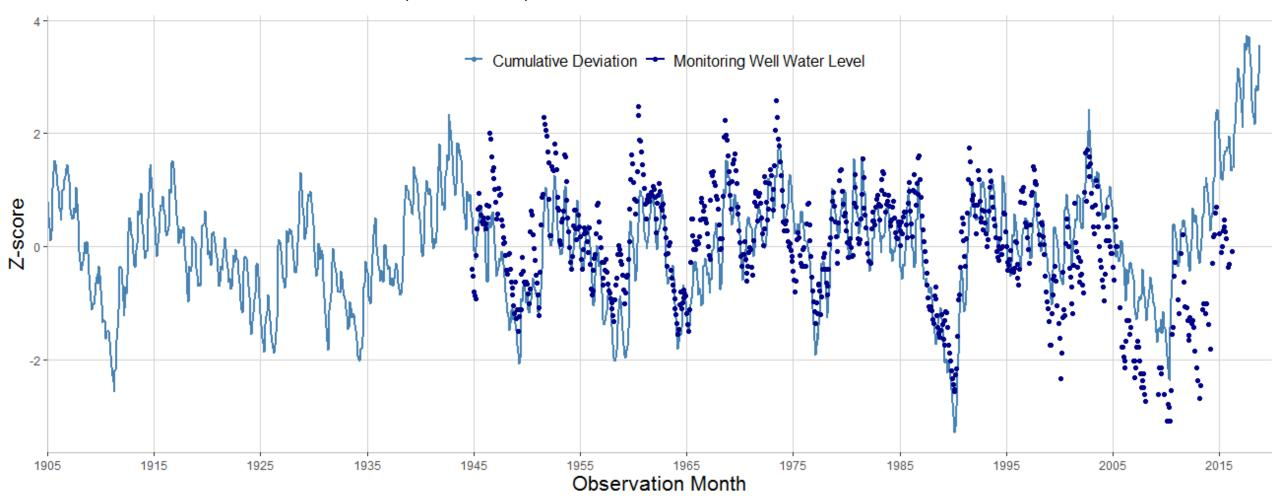


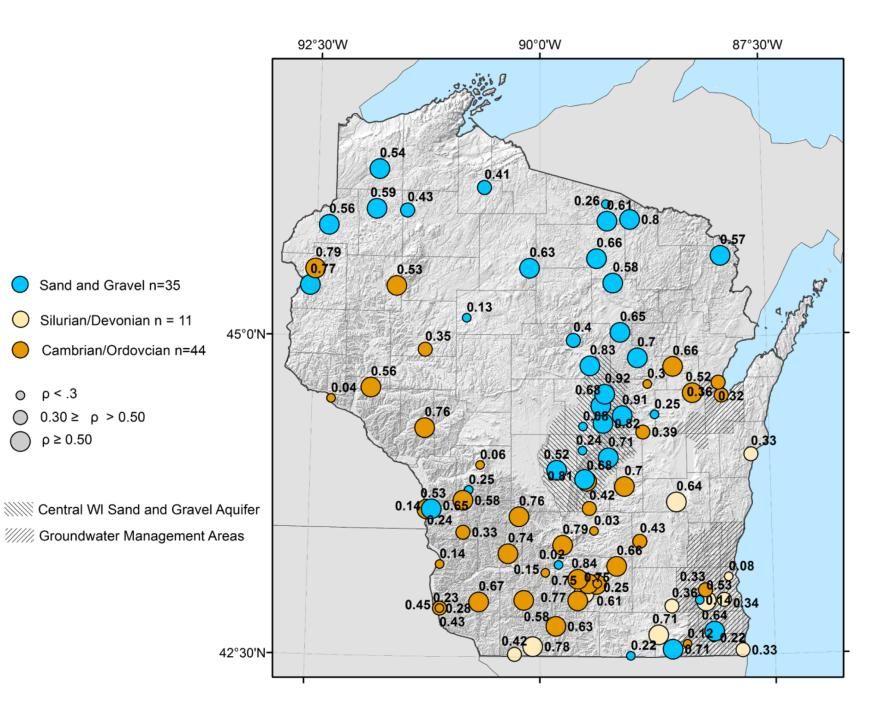


US Long Term USGS Monitoring Well Locations



CDM and Water Level at Rhinelander, Oneida Co., WI





O ρ < .3</p>

ρ≥ 0.50

